

View taken from Cliff Terrace adjacent to the lighthouse.






Figure 8.4-29 (page 1 of 3)
Viewpoint 17: Buckie, Cliff Terrace
Location

Moray Offshore
Renewables Ltd



Buolfruich (74.49 km)

Beatrice Demo (47.02 km)

MacColl (44.35 km)

Stevenson

Telford

Important Viewing Instructions

The photograph is a composite image made up of 5 No 50mm photographs joined together horizontally to form an overall field of view which is wider than that seen in detail by the human eye. For correct perspective viewing, these images must be viewed at an exact distance of 314 mm with one eye whilst curving the image in and exact arc of 72 degrees. This image should only be assessed in the real landscape from the same viewpoint.

Figure 8.4-29 (page 2 of 3) Viewpoint 17: Buckie, Cliff Terrace

Photograph and Wireframe

Layout Scenario 4c

Computer generated wireframe showing the proposed developments Telford (Red), Stevenson (Blue) and MacColl (Green) and other operational wind farm turbines in black

Reproduced from Ordnance Survey Landform Profile digital terrian height data © Crown Copyright 2012. All rights reserved. Licence Number 0100034870



Photomontage view showing the proposed development

Distance to nearest turbine: 44.35 km (MacColl)

Camera: Canon EOS 5D Mark II

Focal Length: 50mm

Horizontal Field of View: 72 degrees Camera Height: 1.5m

Date: 06/09/11

Time: 14:24

Important Viewing Instructions

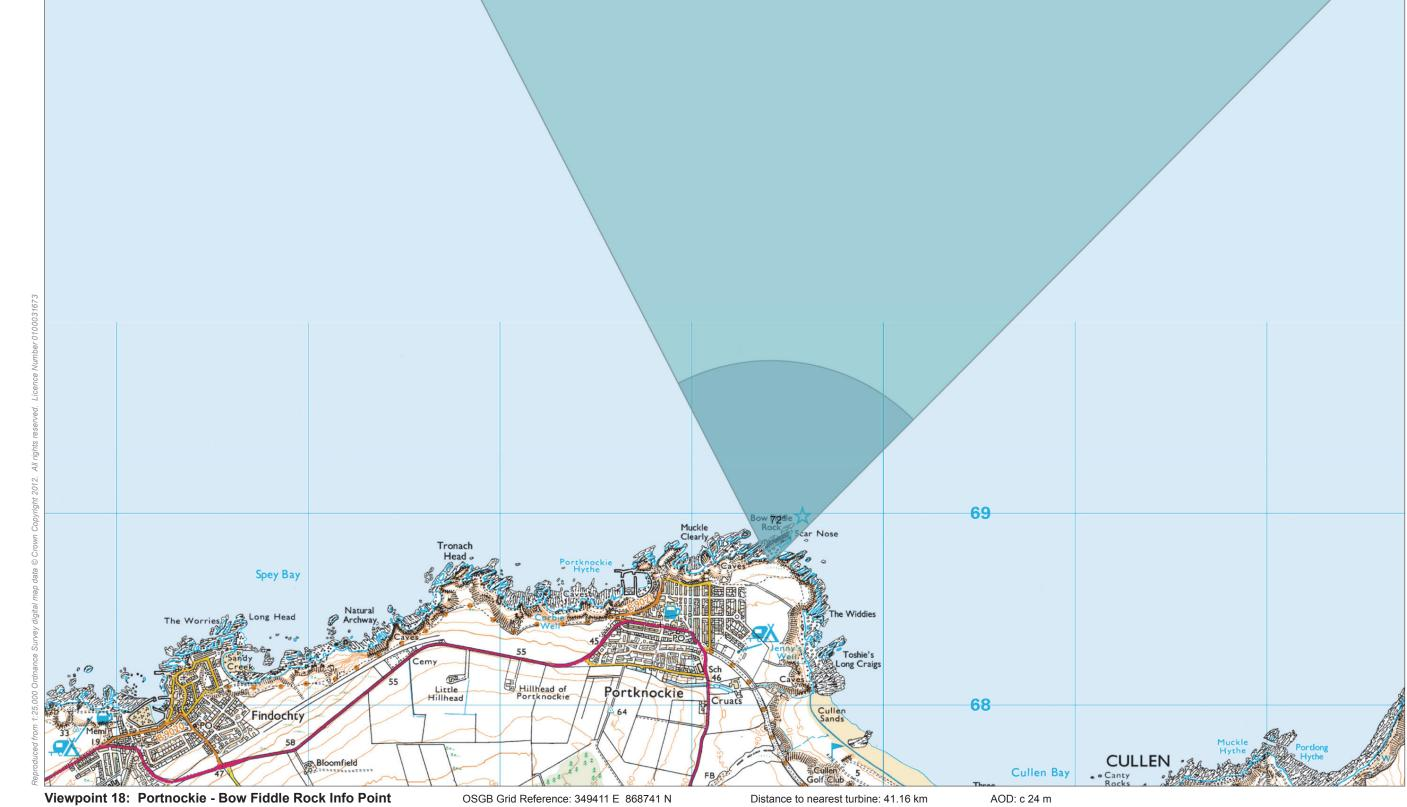
This is a composite image made up of 5 No 50mm photographs joined together horizontally to form an overall field of view which is wider than that seen in detail by the human eye. For correct perspective viewing, this photograph, photomontage and wireline must be viewed at an exact distance of 314 mm with one eye whilst curving the image in and exact arc of 72 degrees.

This image should only be assessed in the real landscape from the same viewpoint.

Figure 8.4-29 (page 3 of 3) Viewpoint 17: Buckie, Cliff Terrace

Photomontage

Layout Scenario 4c



View taken from the coastal path next to Bow Fiddle Rock Information point.







Figure 8.4-30 (page 1 of 3)
Viewpoint 18: Portnockie
Bow Fiddle Rock Info Point Location

Moray Offshore
Renewables Ltd





The photograph is a composite image made up of 5 No 50mm photographs joined together horizontally to form an overall field of view which is wider than that seen in detail by the human eye. For correct perspective viewing, these images must be viewed at an exact distance of 314 mm with one eye whilst curving the image in and exact arc of 72 degrees. This image should only be assessed in the real landscape from the same viewpoint.

Figure 8.4-30 (page 2 of 3)
Viewpoint 18: Portnockie
Bow Fiddle Rock Info Point

Photograph and Wireframe

Layout Scenario 4c

Reproduced from Ordnance Survey Landform Profile digital terrian height data © Crown Copyright 2012. All rights reserved. Licence Number 0100034870

Computer generated wireframe showing the proposed developments Telford (Red), Stevenson (Blue) and MacColl (Green) and other operational wind farm turbines in black



Photomontage view showing the proposed development

Distance to nearest turbine: 41.16 km (MacColl)

Camera: Canon EOS 5D Mark II

Focal Length: 50mm

Horizontal Field of View: 72 degrees

Camera Height: 1.5m

Date: 06/09/11

9/11 Time: 13:55

Important Viewing Instructions

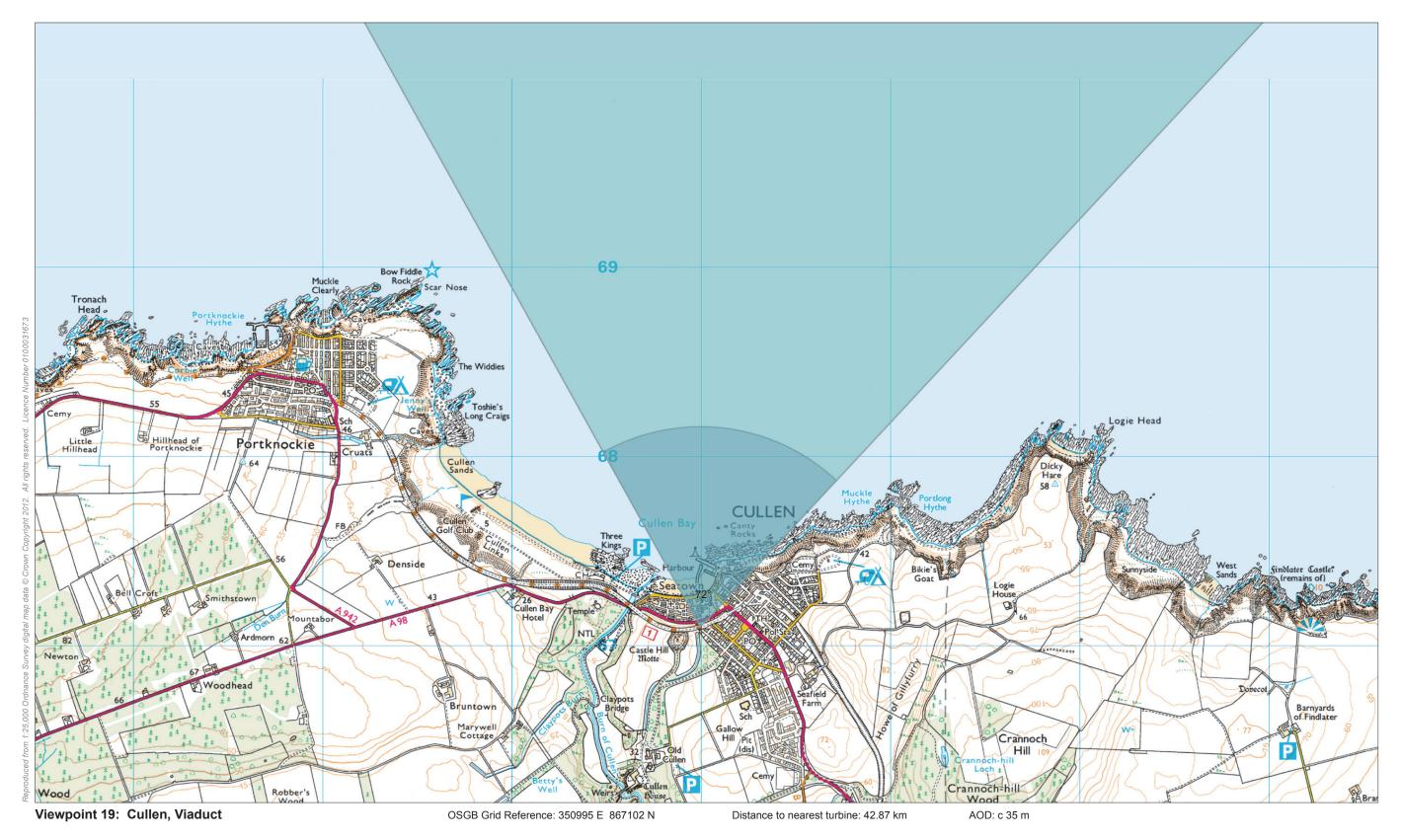
This is a composite image made up of 5 No 50mm photographs joined together horizontally to form an overall field of view which is wider than that seen in detail by the human eye. For correct perspective viewing, this photograph, photomontage and wireline must be viewed at an exact distance of 314 mm with one eye whilst curving the image in and exact arc of 72 degrees.

This image should only be assessed in the real landscape from the same viewpoint.

Figure 8.4-30 (page 3 of 3)
Viewpoint 18: Portnockie
Bow Fiddle Rock Info Point

Photomontage

Layout Scenario 4c



View taken from footpath on elevated viaduct in Cullen






Figure 8.4-31 (page 1 of 2)
Viewpoint 19: Cullen, Viaduct
Location

Moray Offshore
Renewables Ltd



Buolfruich (76.58 km)

Beatrice Demo (47.45 km)

MacColl (42.87 km)

Important Viewing Instructions

The photograph is a composite image made up of 5 No 50mm photographs joined together horizontally to form an overall field of view which is wider than that seen in detail by the human eye. For correct perspective viewing, these images must be viewed at an exact distance of 314 mm with one eye whilst curving the image in and exact arc of 72 degrees. This image should only be assessed in the real landscape from the same viewpoint.

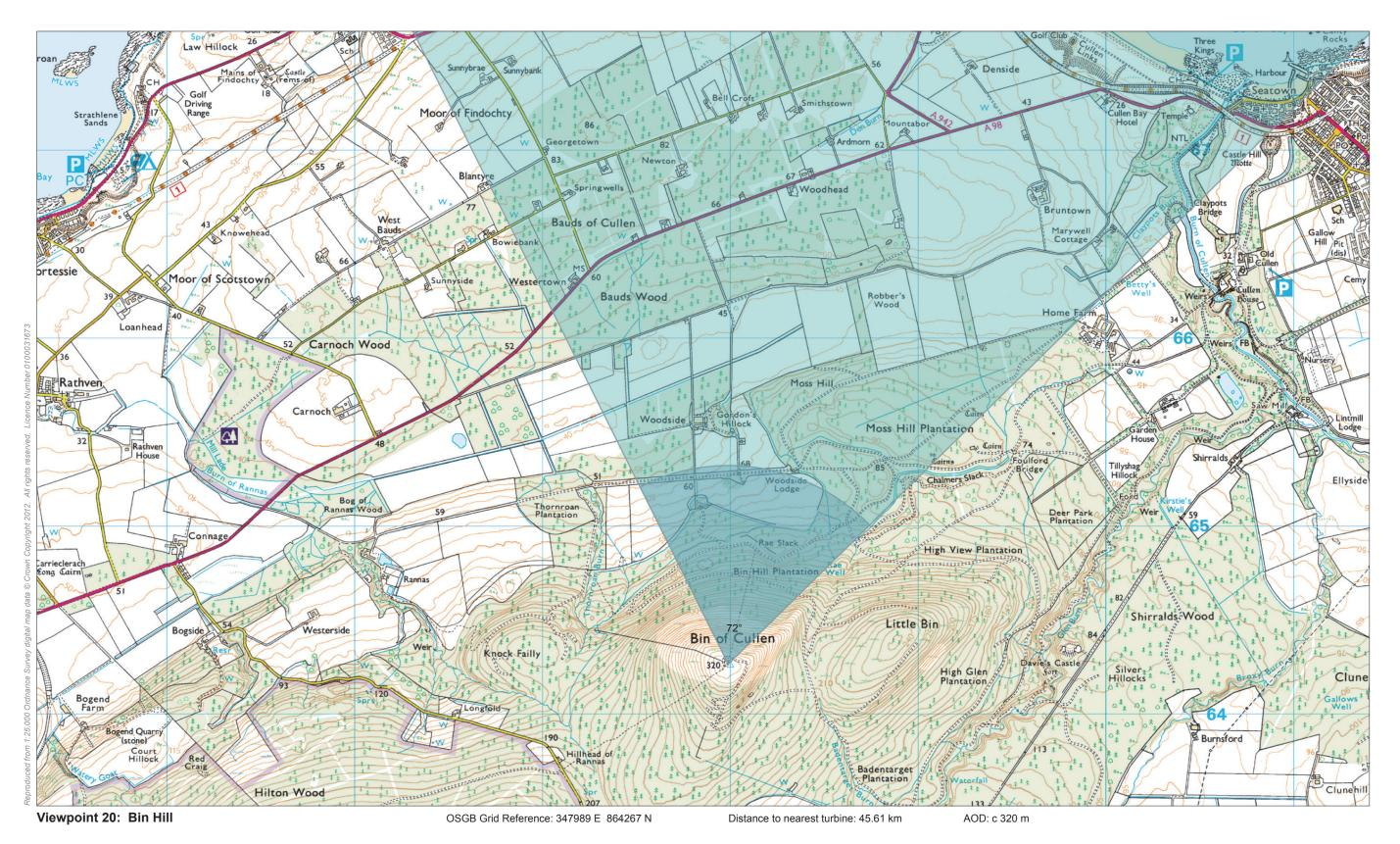
Figure 8.4-31 (page 2 of 2) Viewpoint 19: Cullen, Viaduct

Photograph and Wireframe

Layout Scenario 4c

Computer generated wireframe showing the proposed developments Telford (Red), Stevenson (Blue) and MacColl (Green) and other operational wind farm turbines in black

Reproduced from Ordnance Survey Landform Profile digital terrian height data © Crown Copyright 2012. All rights reserved. Licence Number 0100034870



View taken from summit of Bin Hill near trig point






Figure 8.4-32 (page 1 of 2)
Viewpoint 20: Bin Hill
Location

Moray Offshore
Renewables Ltd