

This image should be viewed with both eyes from a distance of approximately 500mm*

Figure 8.4-21 (page 4 of 5) Viewpoint 9: Dunbeath (nr Heritage Centre)

Photomontage (The Highland Council Visualisation Standards, 50 mm) Layout Scenario 4c





This image should be viewed with both eyes from a distance of approximately 500mm*

(Stevenson)




Figure 8.4-21 (page 5 of 5) Viewpoint 9: Dunbeath (nr Heritage Centre)

Photomontage (The Highland Council Visualisation Standards, 75 mm) Layout Scenario 4c







Existing night time view from Dunbeath (nr Heritage Centre)

Distance to nearest turbine: 33.91 km (Stevenson)

Camera: Canon EOS 5D Mark II

Focal Length: 50mm

Horizontal Field of View: 72mm

Important Viewing Instructions

The photograph is a composite image made up of 5 No 50mm photographs joined together horizontally to form an overall field of view which is wider than that seen in detail by the human eye. For correct perspective viewing, these images must be viewed at an exact distance of 314 mm with one eye whilst curving the image in and exact arc of 72 degrees. This image should only be assessed in the real landscape from the same viewpoint.

Date: 09/07/2012		Revision: B	
Ref:	8460001-PPW0201-OPE-MAP-063		

Camera Height: 1.5m

Date: 09/05/12

Time: 21:47

Figure 8.4-21c Viewpoint 9: Dunbeath (Night time view)

Photograph

Layout Scenario 4c

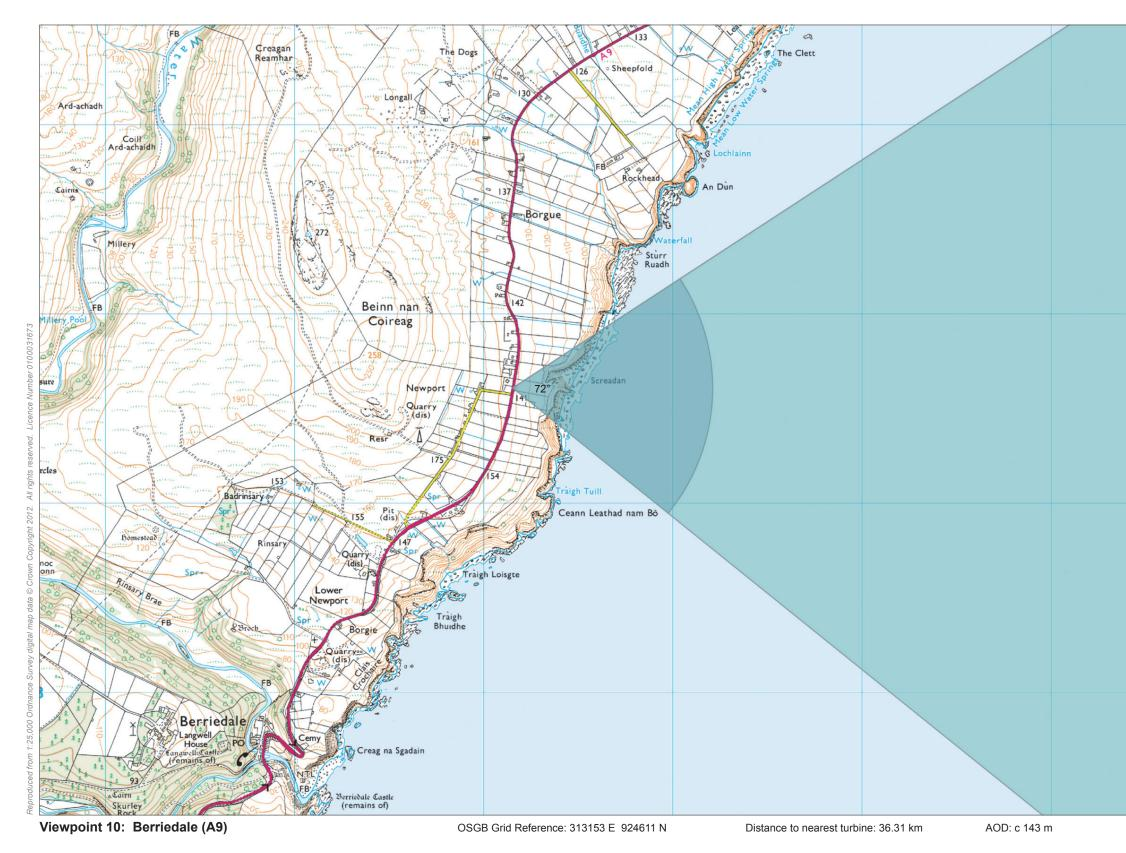


This image should be viewed with both eyes from a distance of approximately 500mm*

Computer generated visual representation showing possible effect of night time lighting of the Telford, Stevenson and MacColl Wind Farm sites and Offshore Substation Platforms from Dunbeath (nr Heritage Centre)

Date: 09/07/2012		Revision: B	
	Ref:	8460001-PPW020	1-OPE-MAP-064

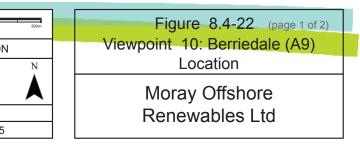
(Night time view) Photomontage (The Highland Council Visualisation Standards, 50 mm) Layout Scenario 4c



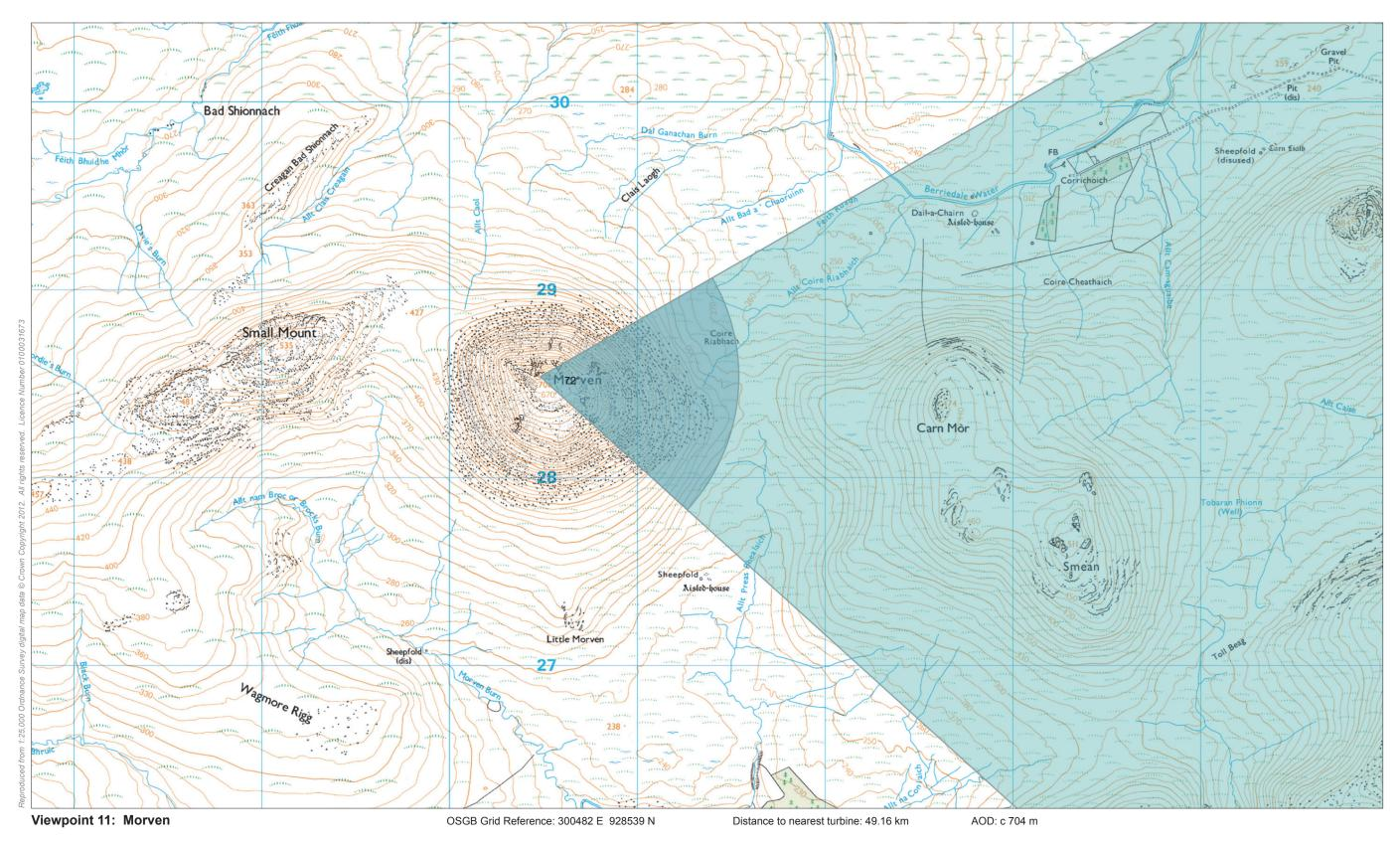
Viewpoint taken at junction with minor road off A9 at Newport on stretch of A9 between Berriedale and Borgue.



Sca	e in m	etres: 1:	20,000	0	250
Geodetic Parameters: WGS84 UTM Zone 30N					
Revi	luced: ewed: oved:	SM			
Date	: 09/07	7/2012		Revisi	on: B
Ref:	8	460001-	PPW020	1-OPE-	MAP-065







Viewpoint taken from rocky summit of Morven (706m AOD)

