

This image should be viewed with both eyes from a distance of approximately 500mm\*

Figure 8.4-16 (page 4 of 5) Viewpoint 4: Wick Bay


Photomontage (The Highland Council Visualisation Standards, 50 mm) Layout Scenario 4c




This image should be viewed with both eyes from a distance of approximately 500mm\*

Figure 8.4-16 (page 5 of 5) Viewpoint 4: Wick Bay

Photomontage (The Highland Council Visualisation Standards, 75 mm) Layout Scenario 4c



Reproduced from Ordnance Survey Landform Profile digital terrian height data 💿 Crown Copyright 2012. All rights reserved. Licence Number 0100034870



Reproduced from Ordnance Survey Landform Profile digital terrian height data 💿 Crown Copyright 2012. All rights reserved. Licence Number 0100034870



Existing night time view from Wick Bay

Distance to nearest turbine: 26.10 km (Telford)

Camera: Canon EOS 5D Mark II

Focal Length: 50mm

Horizontal Field of View: 72mm

## Important Viewing Instructions

The photograph is a composite image made up of 5 No 50mm photographs joined together horizontally to form an overall field of view which is wider than that seen in detail by the human eye. For correct perspective viewing, these images must be viewed at an exact distance of 314 mm with one eye whilst curving the image in and exact arc of 72 degrees. This image should only be assessed in the real landscape from the same viewpoint.

Date: 09/07/2012		Revision: B
Ref:	8460001-PPW0201-OPE-MAP-054	

Camera Height: 1.5m

Date: 09/05/12

Time: 22:31

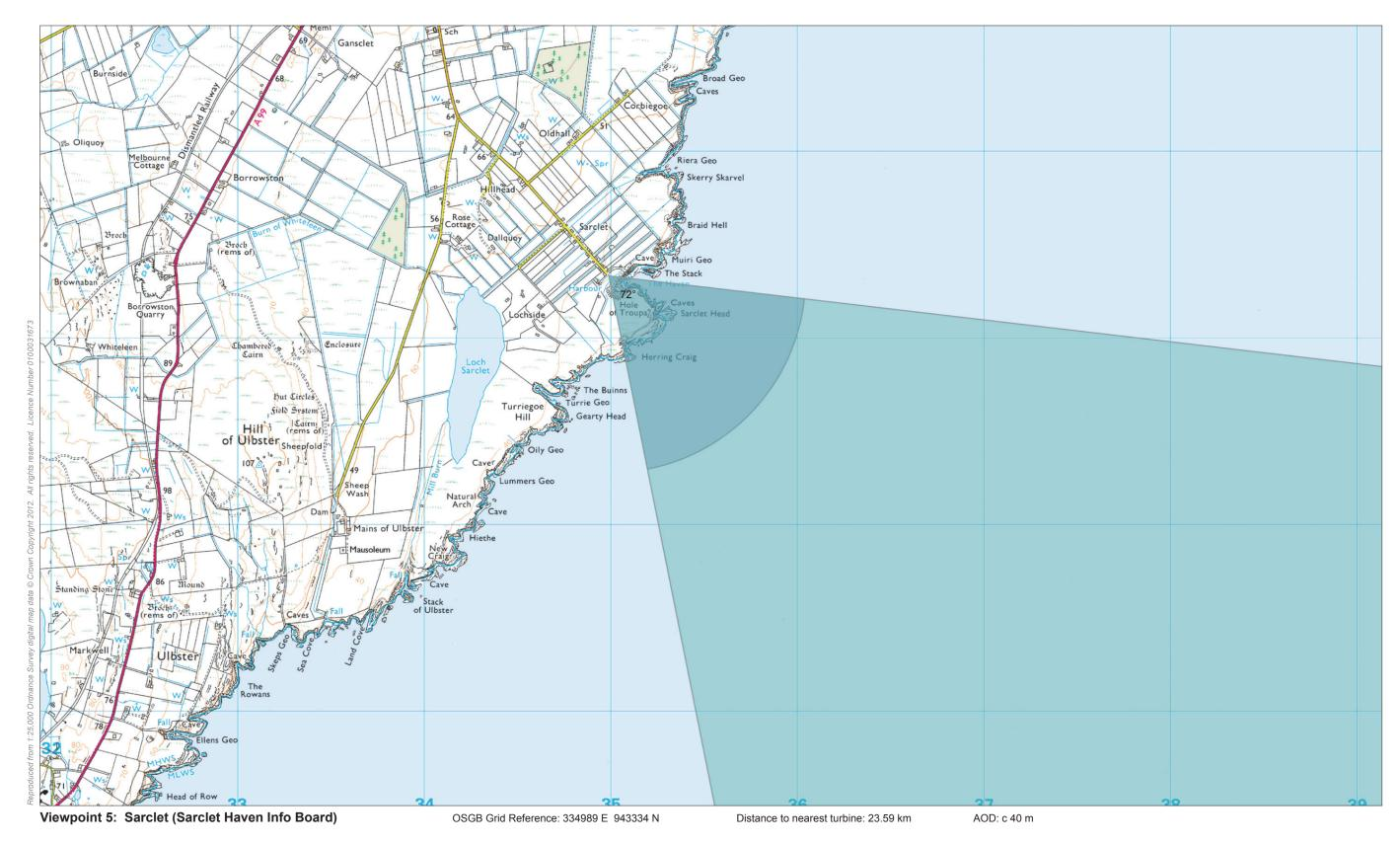
Figure 8.4-16c Viewpoint 4: Wick Bay (Night time view)

Photograph


Layout Scenario 4c



Photomontage (The Highland Council Visualisation Standards, 50 mm) Layout Scenario 4c



View from end of minor road leading to informal footpath to Sarclet Haven.







## Important Viewing Instructions

This is a composite image made up of 5 No 50mm photographs joined together horizontally to form an overall field of view which is wider than that seen in detail by the human eye. For correct perspective viewing, this photograph, photomontage and wireline must be viewed at an exact distance of 314 mm with one eye whilst curving the image in and exact arc of 72 degrees.

This image should only be assessed in the real landscape from the same viewpoint.

Camera Height: 1.5m

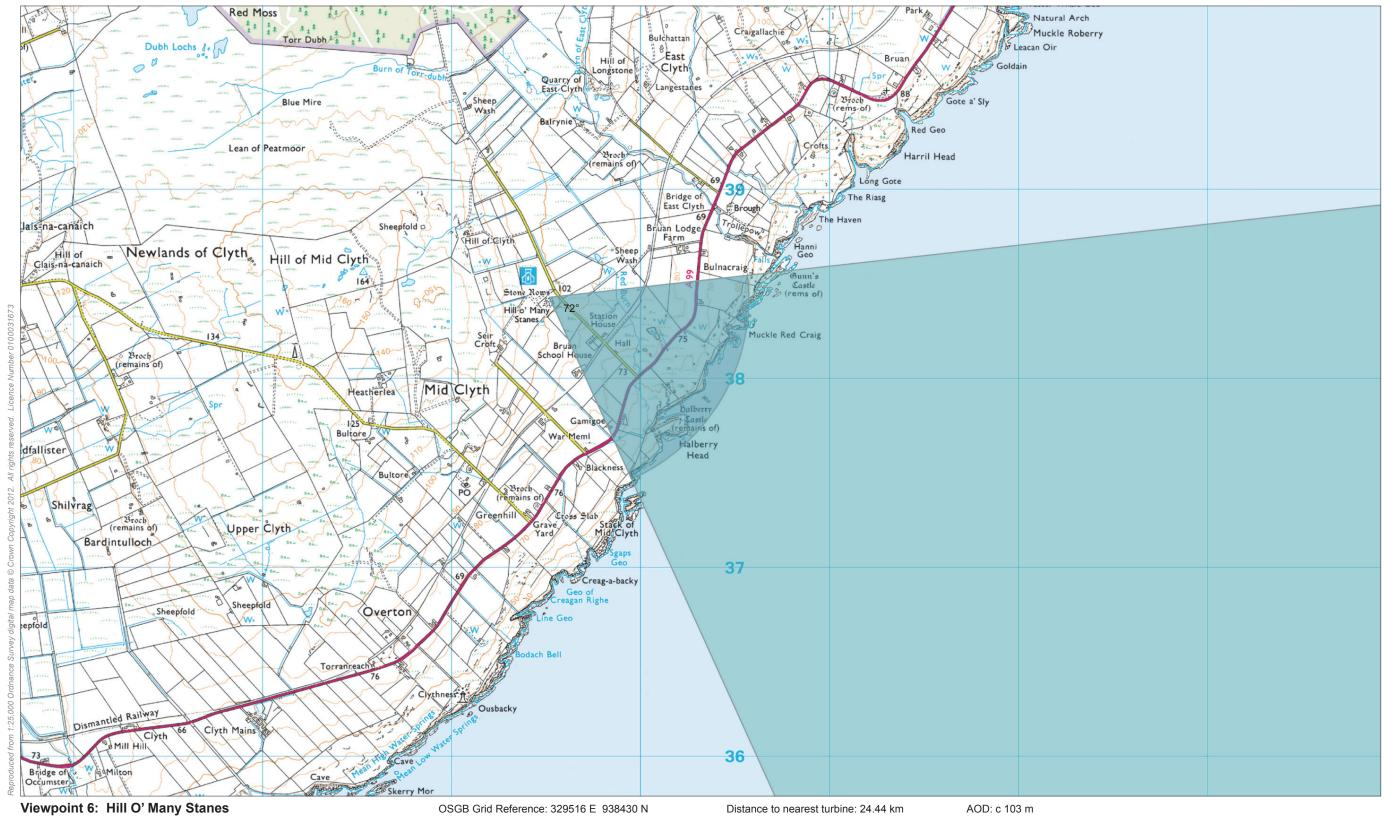
Date: 03/09/11

Time: 13:07

Figure 8.4-17 (page 3 of 3) Viewpoint 5: Sarclet

Photomontage

Layout Scenario 4c



written appro prior without itted not be shall pue suband cont of  ${\odot}$  COPYRIGHT STATEMENT: Moray Offshore Renewables Ltd  ${\odot}$  2012. This document is the property

View from footpath at Hill O' Many Stanes

