



ONTARIO LINE TECHNICAL ADVISOR

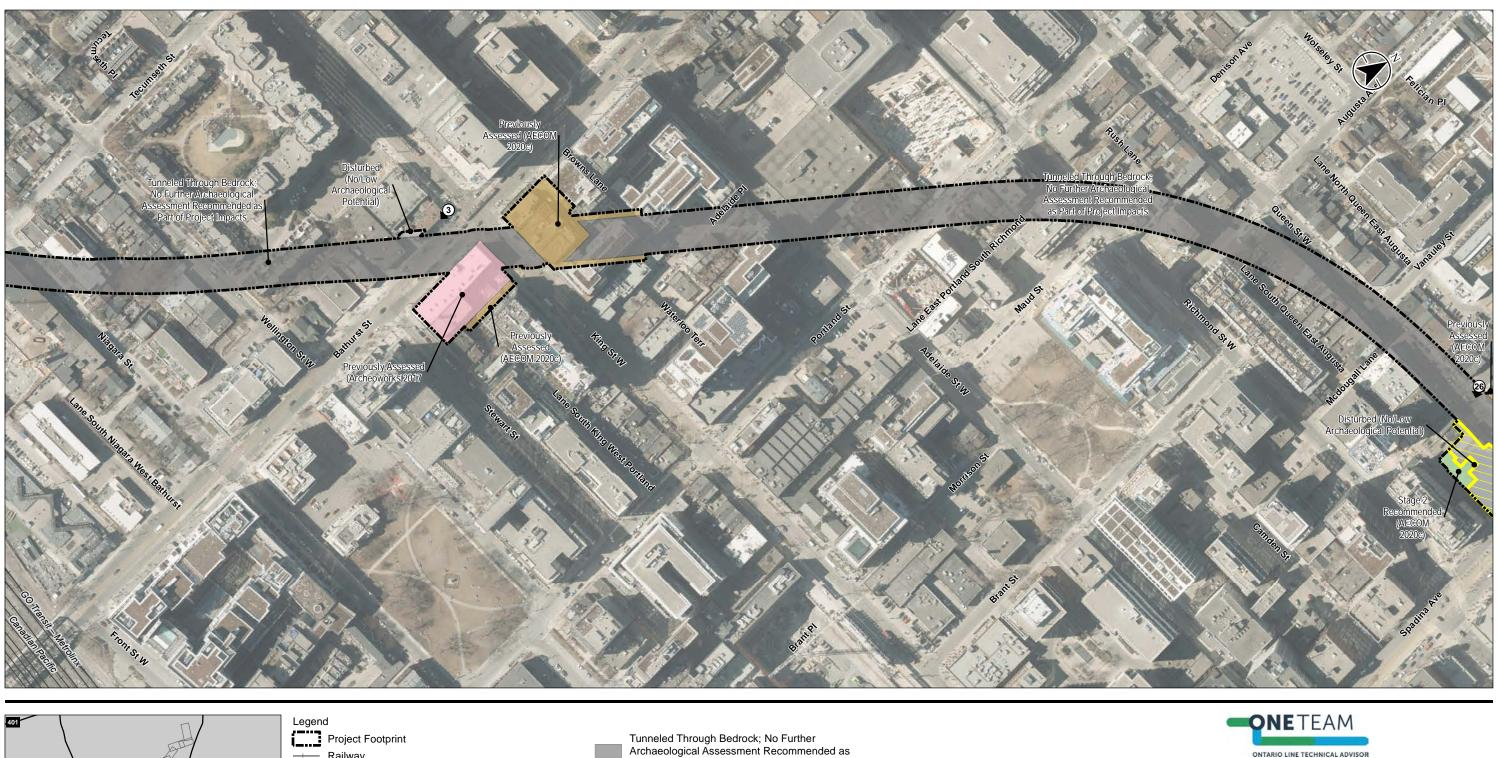
Project Location Toronto, ON

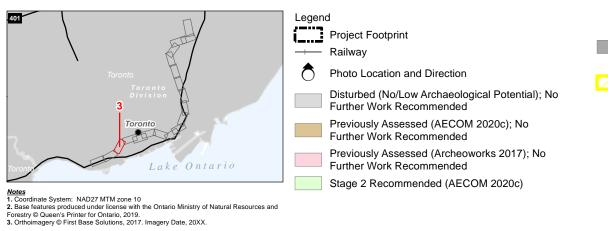
Prepared by BCC on 2022-03-22

160560009 REVA

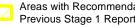
Client/Project 160560009 RE HDR CORPORATION ONTARIO LINE TA STAGE 1 ARCHAEOLOGICAL ASSESSMENT Figure No. 15.2

metres 1:2,500 (At original document size of 11x17) Title Archaeology Potential

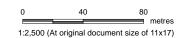




Tunneled Through Bedrock; No Further Archaeological Assessment Recommended as Part of Project Impacts



Areas with Recommendations Differing from Previous Stage 1 Reporting



Disclaimer: This document has been prepared based on information provided by others as cited in the Notes section. Stantec has not verified the accuracy and/or completeness of this information and shall not be responsibility for data supplied in electronic format, and the recipient accepts full responsibility for verifying the accuracy and/or completeness of the data.

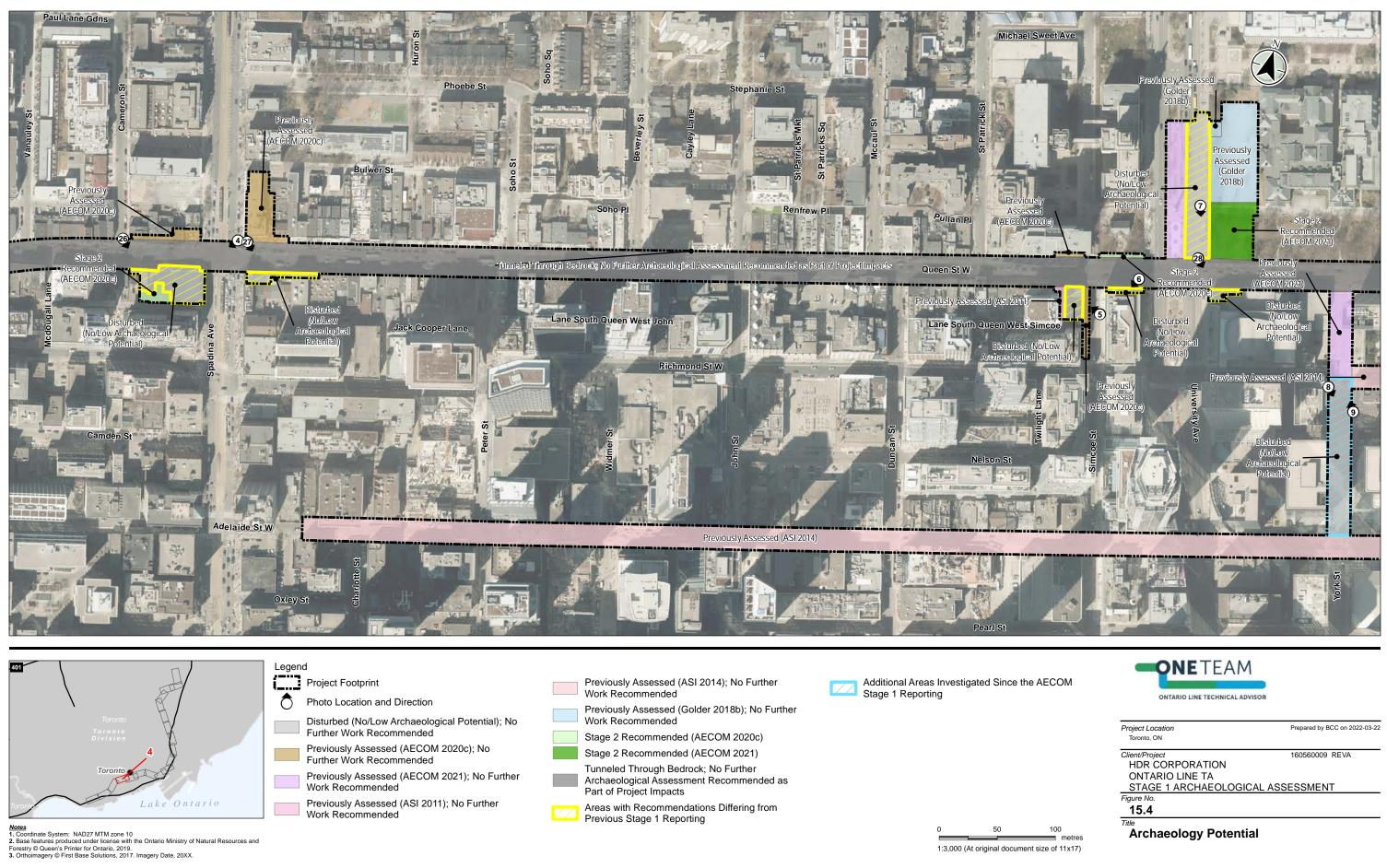
Project Location Toronto, ON

Prepared by BCC on 2022-03-22

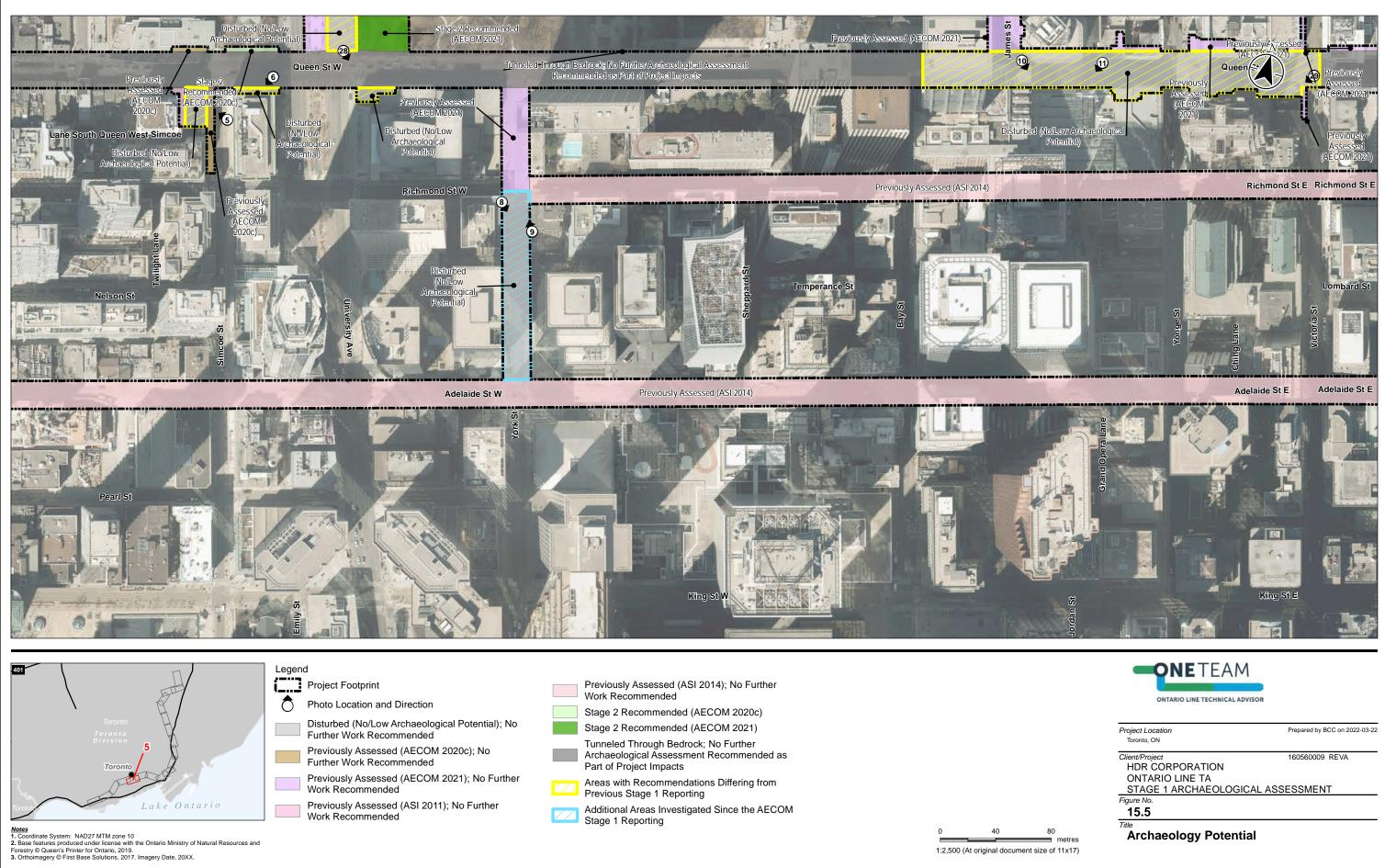
160560009 REVA

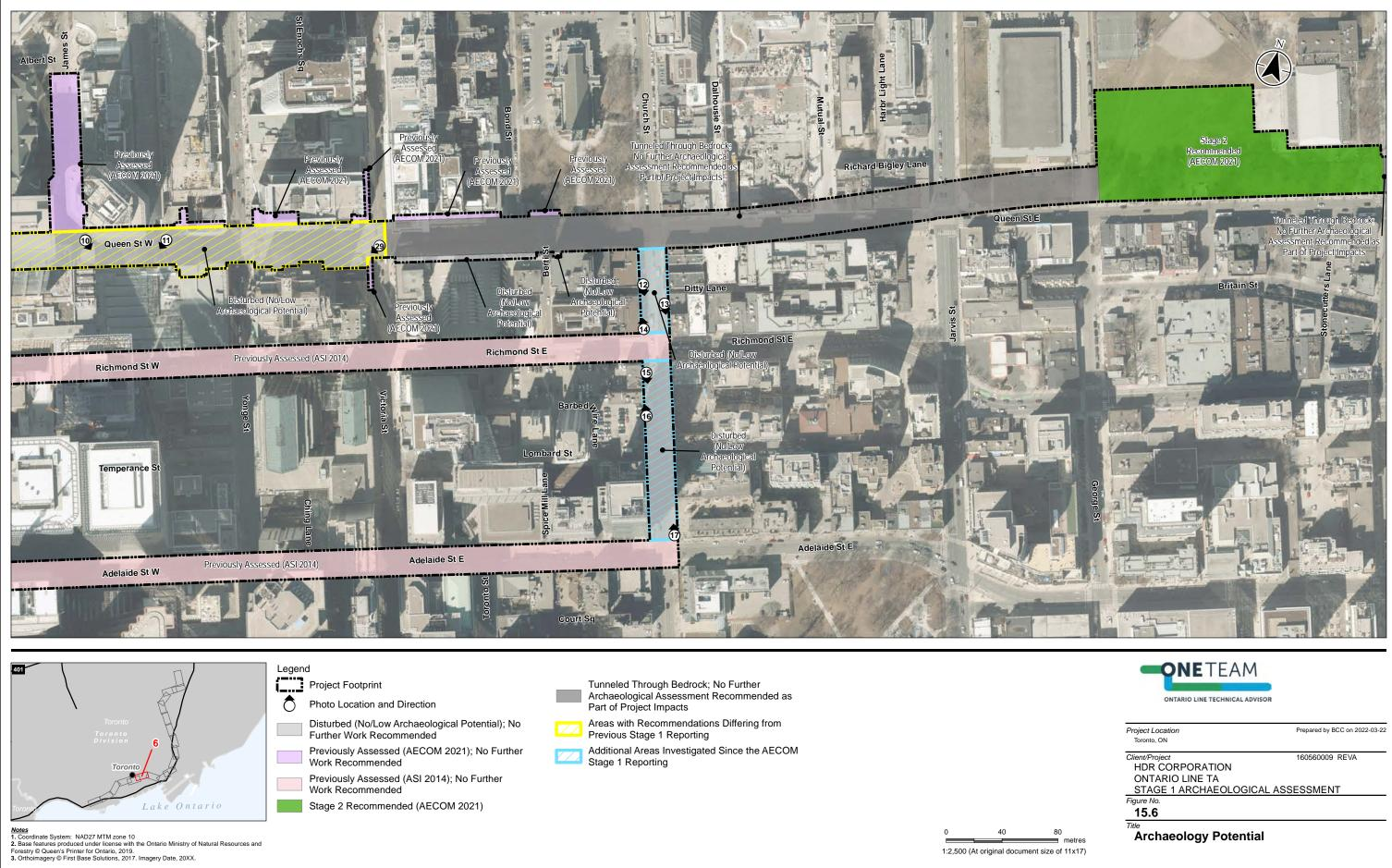
Client/Project 160560009 RE HDR CORPORATION ONTARIO LINE TA STAGE 1 ARCHAEOLOGICAL ASSESSMENT Figure No. 15.3

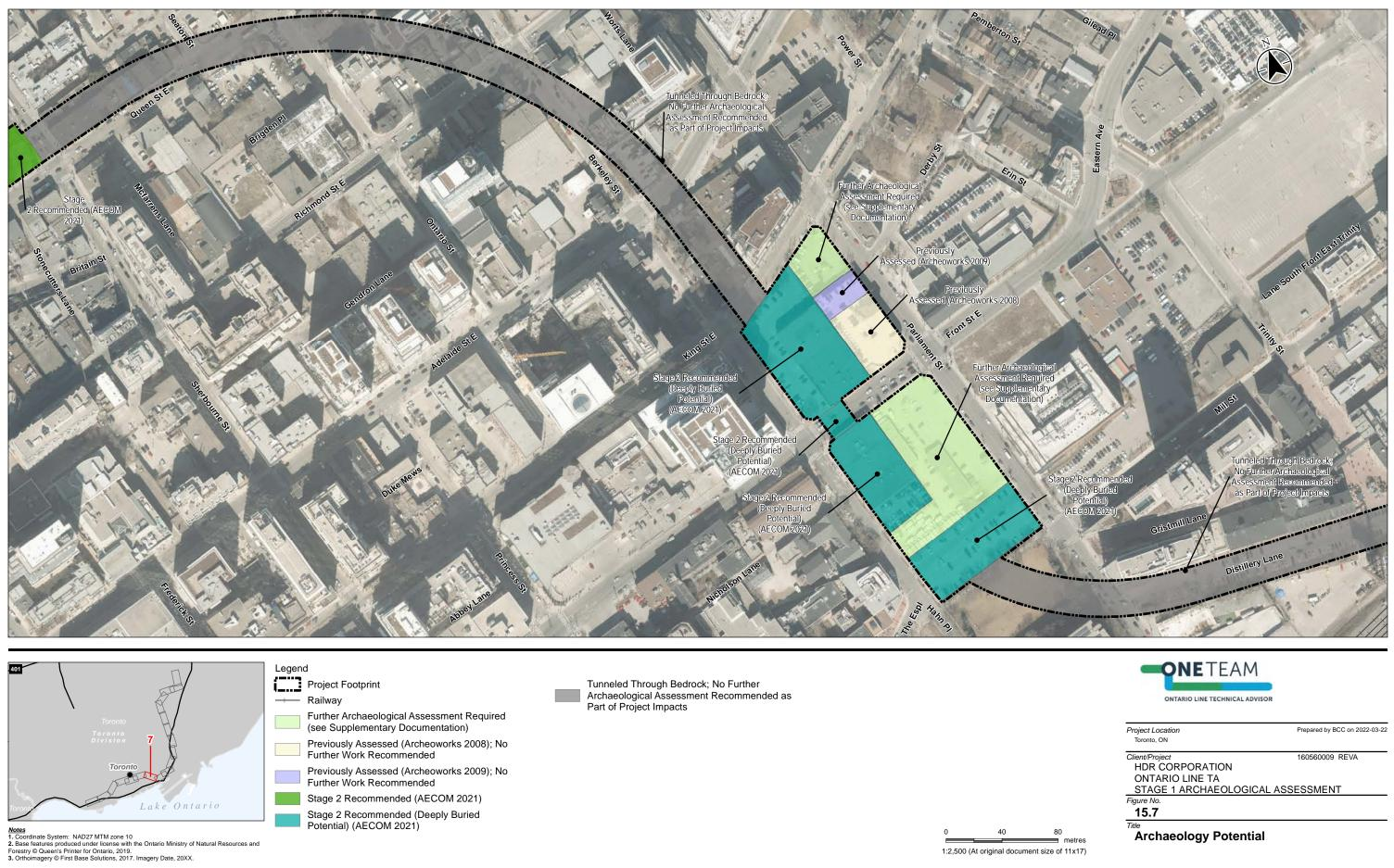
Title Archaeology Potential

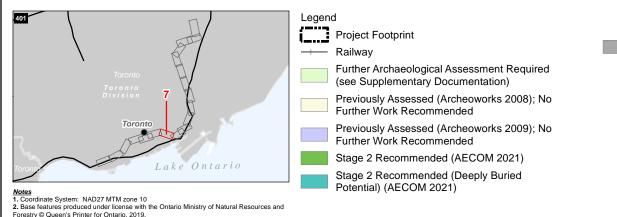


Disclaimer: This document has been prepared based on information provided by others as cited in the Notes section. Stantec has not verified the accuracy and/or completeness of this information

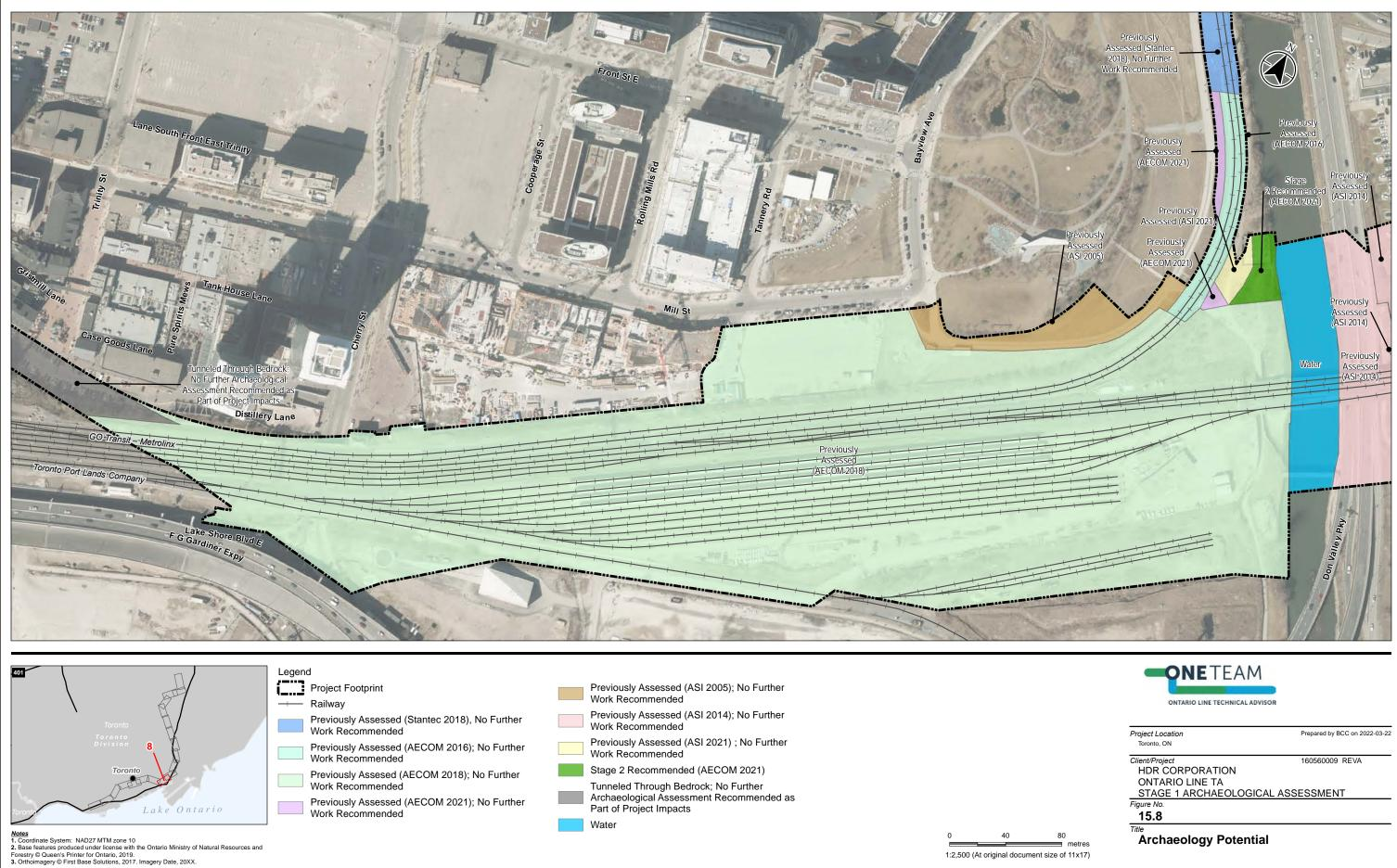


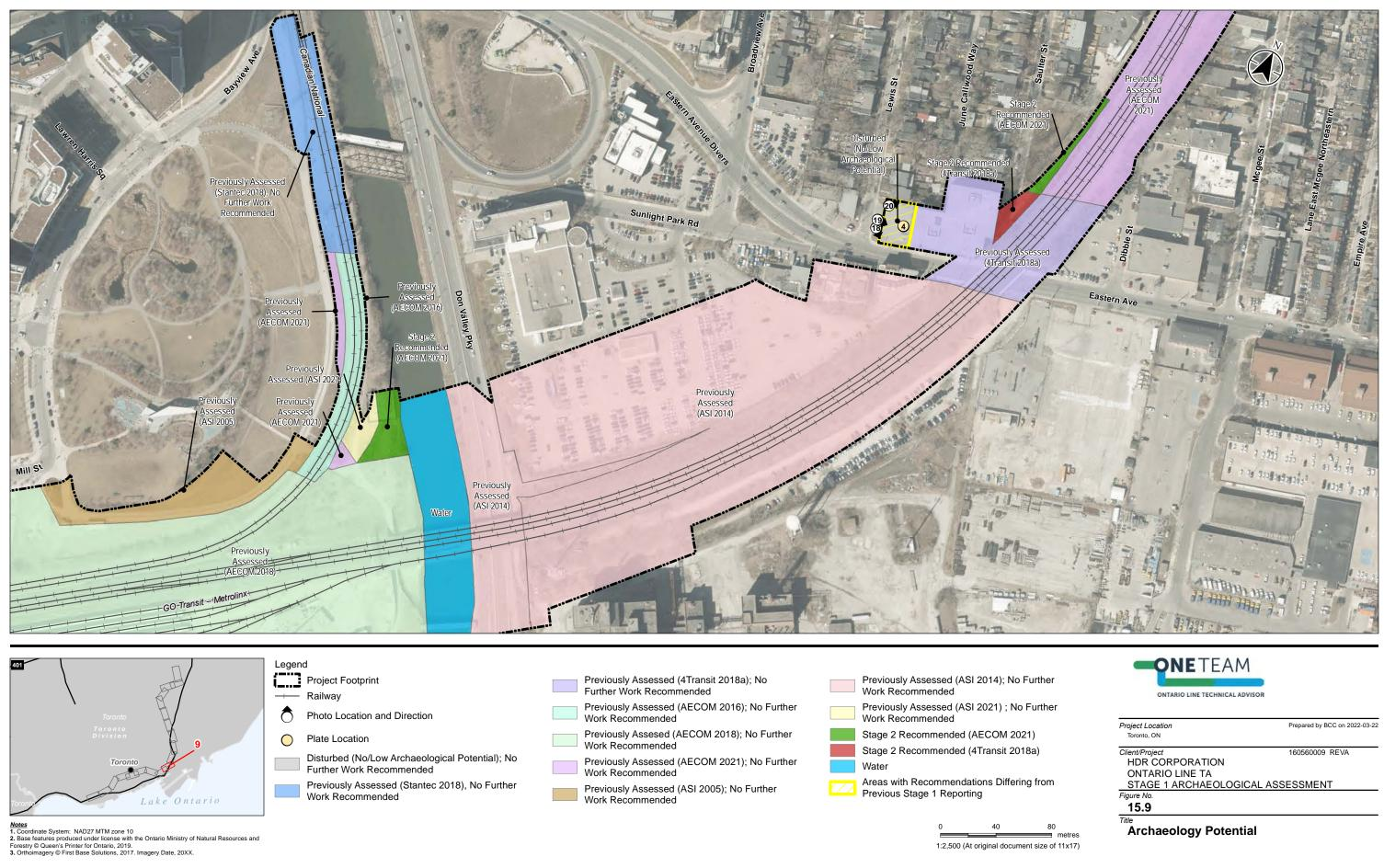




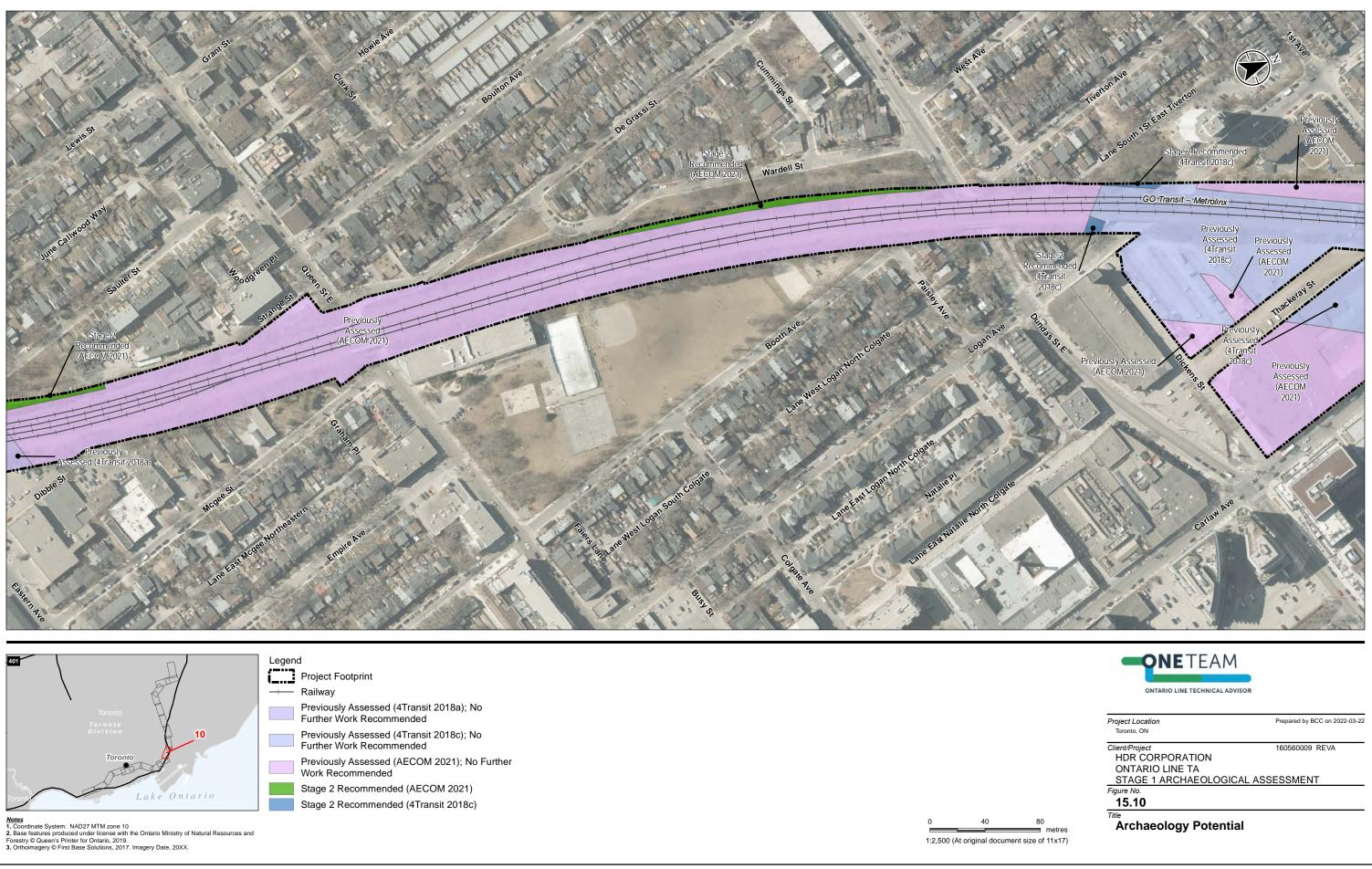


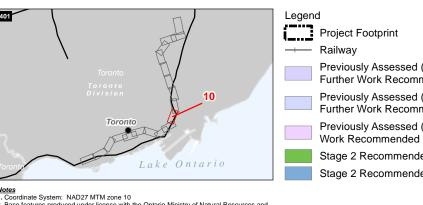


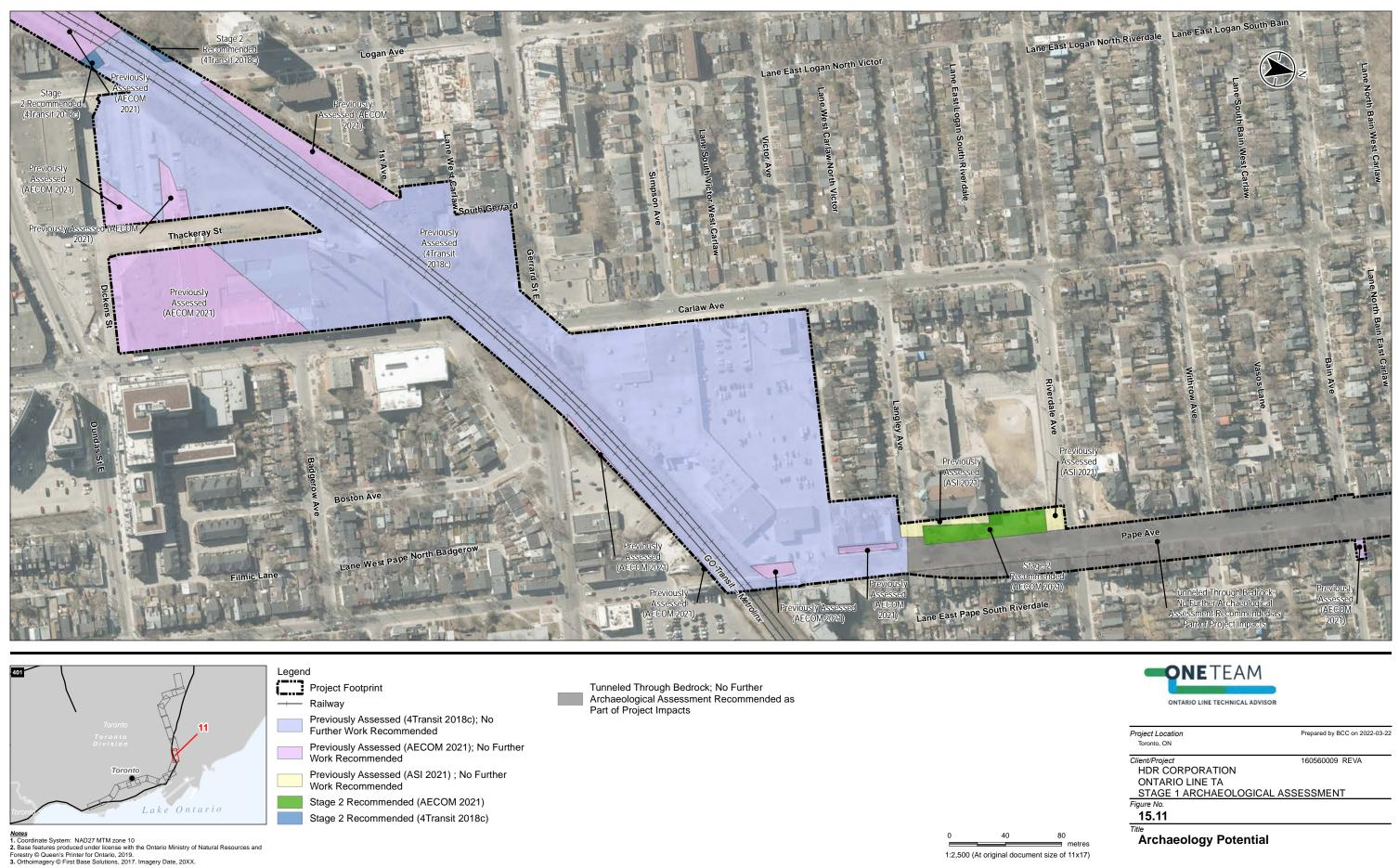


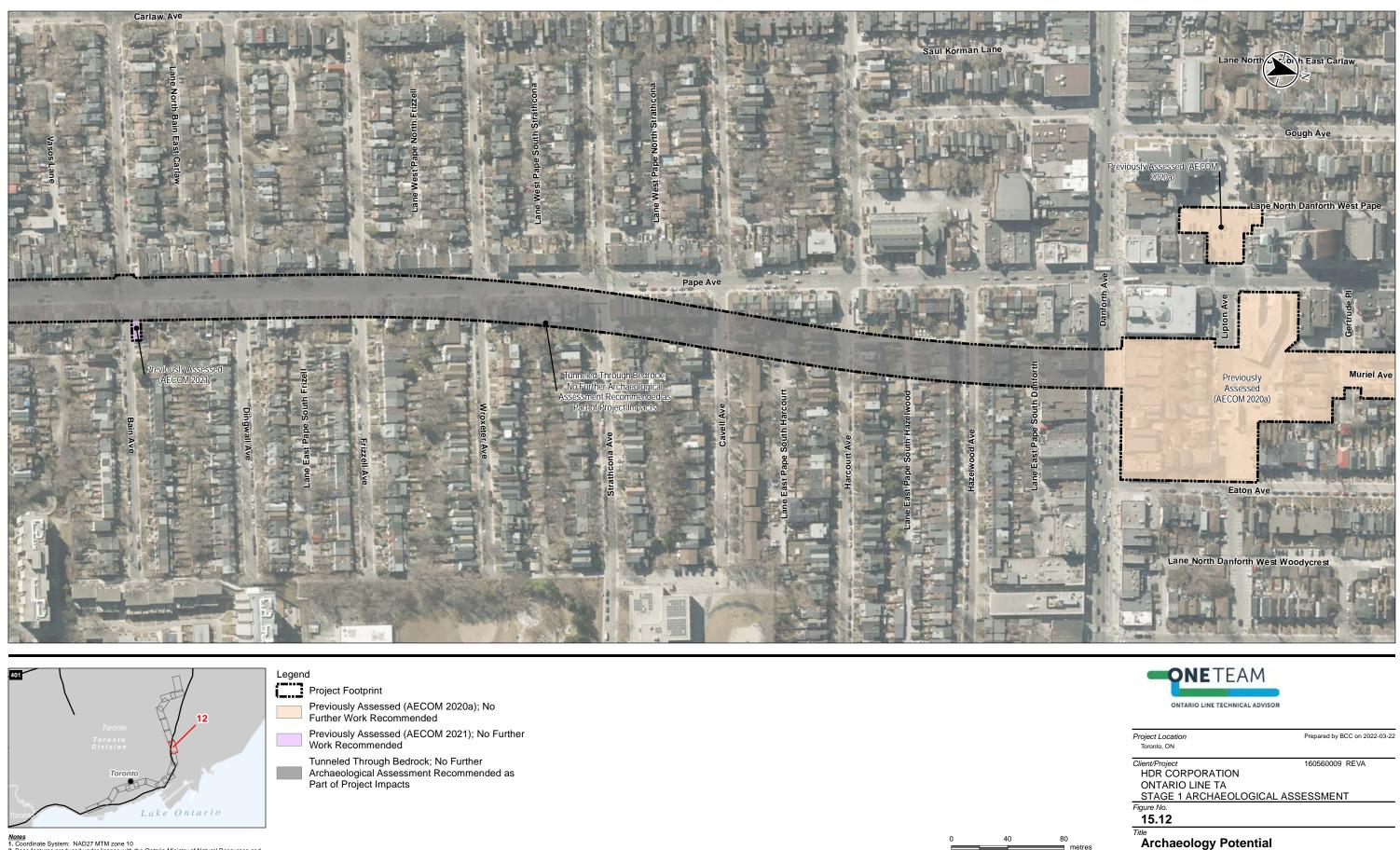


r er		R
	Project Location Toronto, ON	Prepared by BCC on 2022-03-22
	Client/Project HDR CORPORATION ONTARIO LINE TA	160560009 REVA
1	STAGE 1 ARCHAEOLOGICAL Figure No. 15.9	ASSESSMENT
0 metres of 11x17)	Title Archaeology Potential	









 Notes

 1. Coordinate System: NAD27 MTM zone 10

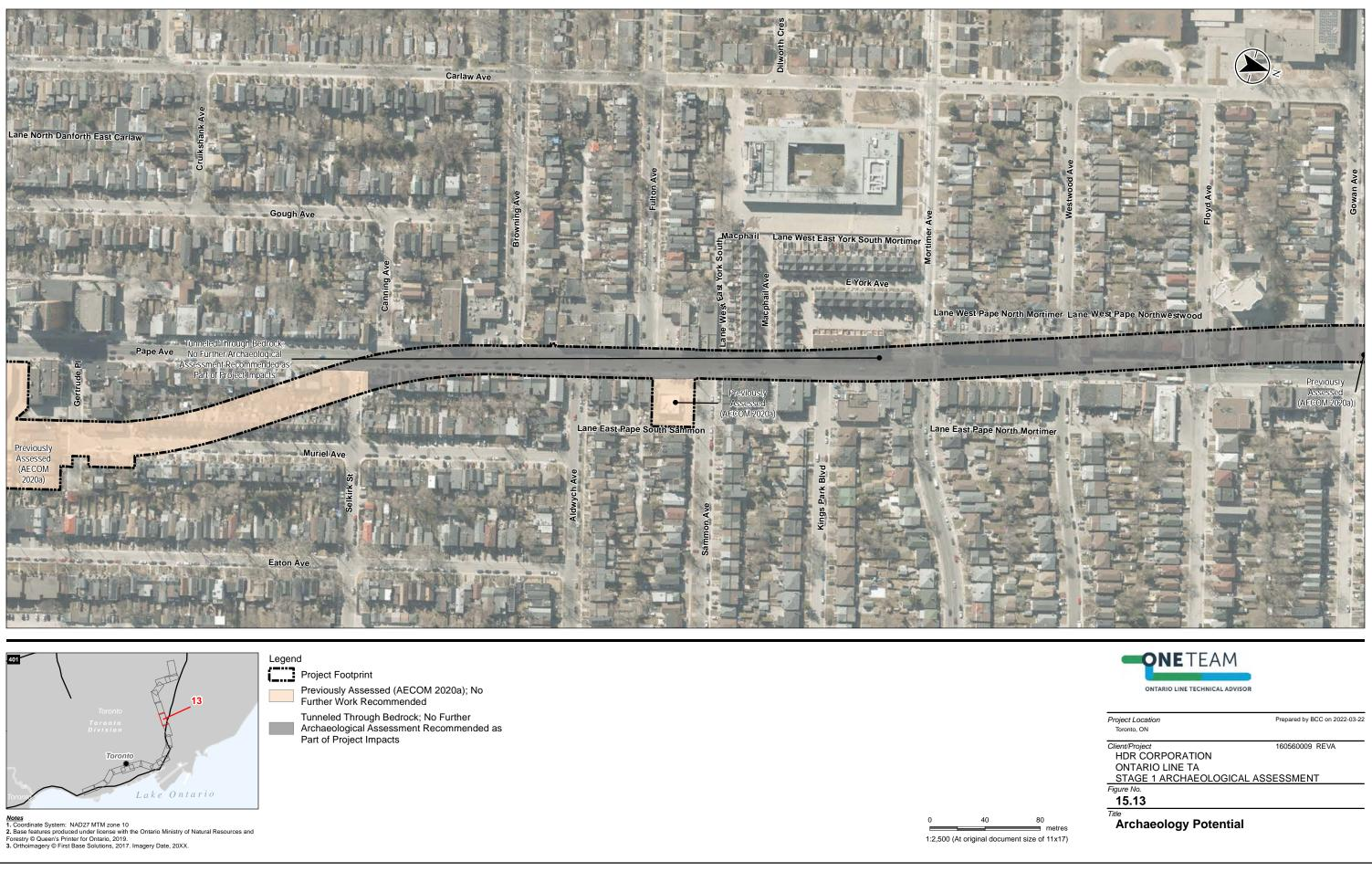
 2. Base features produced under license with the Ontario Ministry of Natural Resources and Forestry © Queen's Printer for Ontario, 2019.

 3. Orthoimagery © First Base Solutions, 2017. Imagery Date, 20XX.

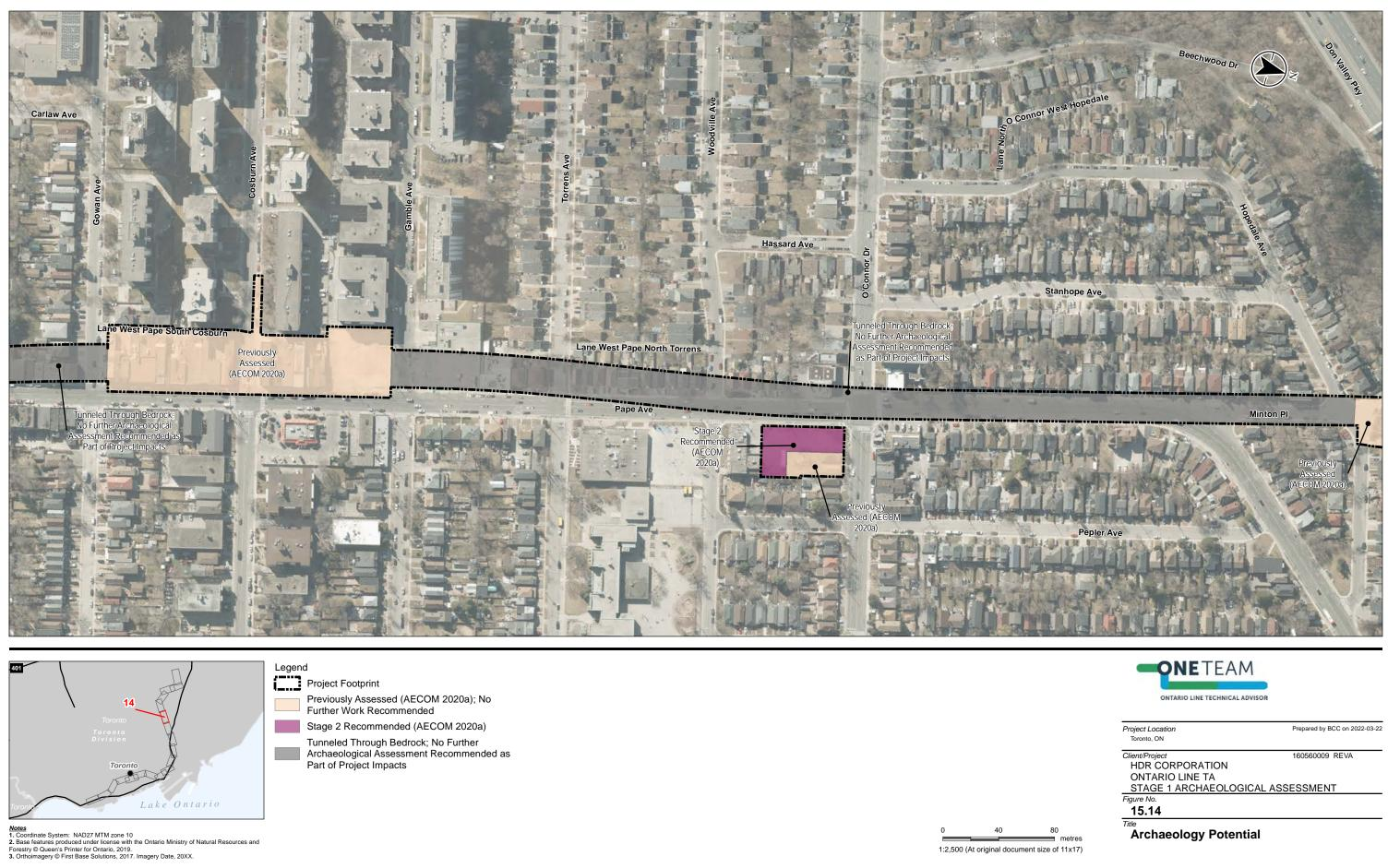
1:2,500 (At original document size of 11x17)

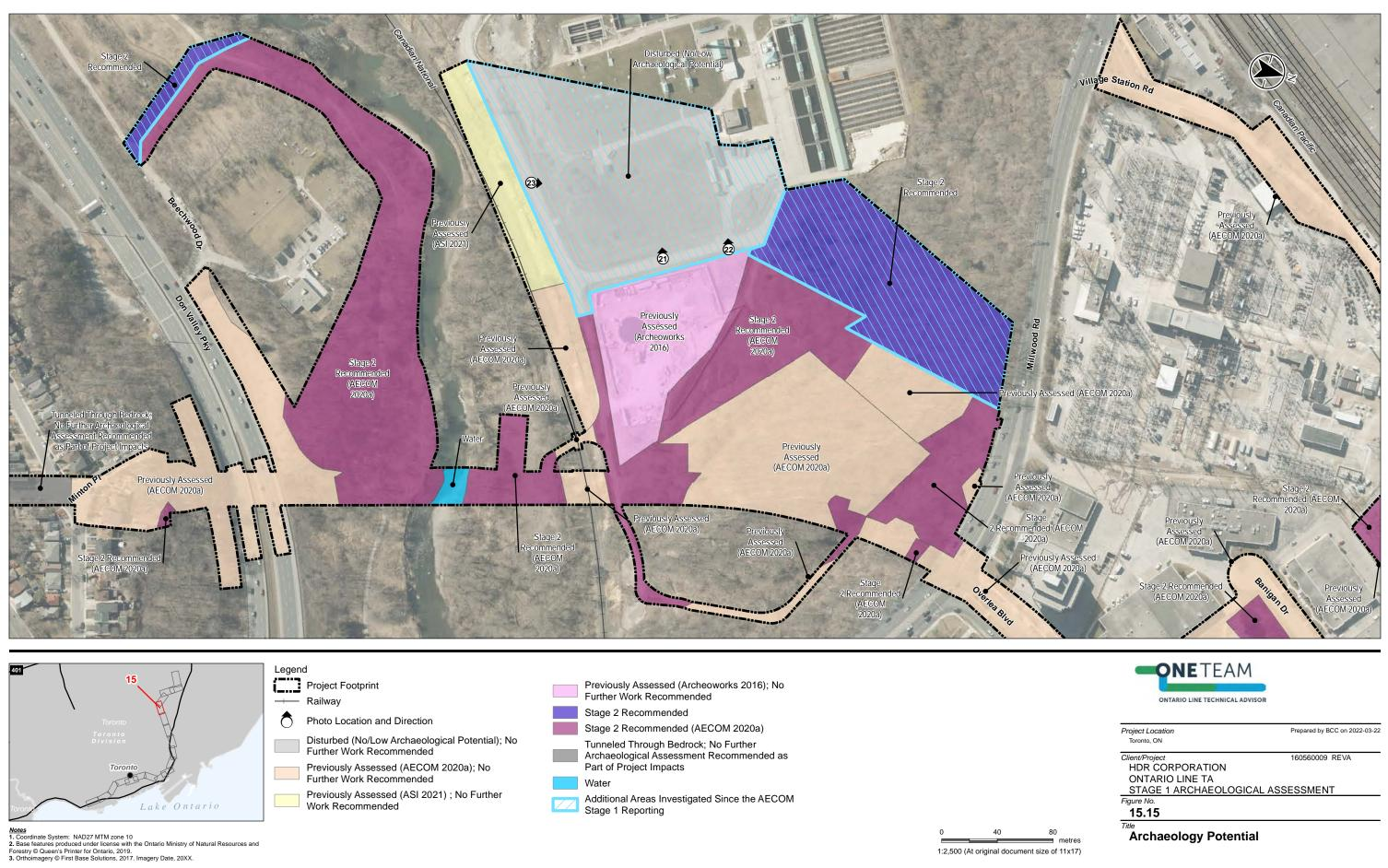
Disclaimer: This document has been prepared based on information provided by others as cited in the Notes section. Stantec has not verified the accuracy and/or completeness of this information and shall not be responsibility for data supplied in electronic format, and the recipient accepts full responsibility for verifying the accuracy and/or completeness of the data.

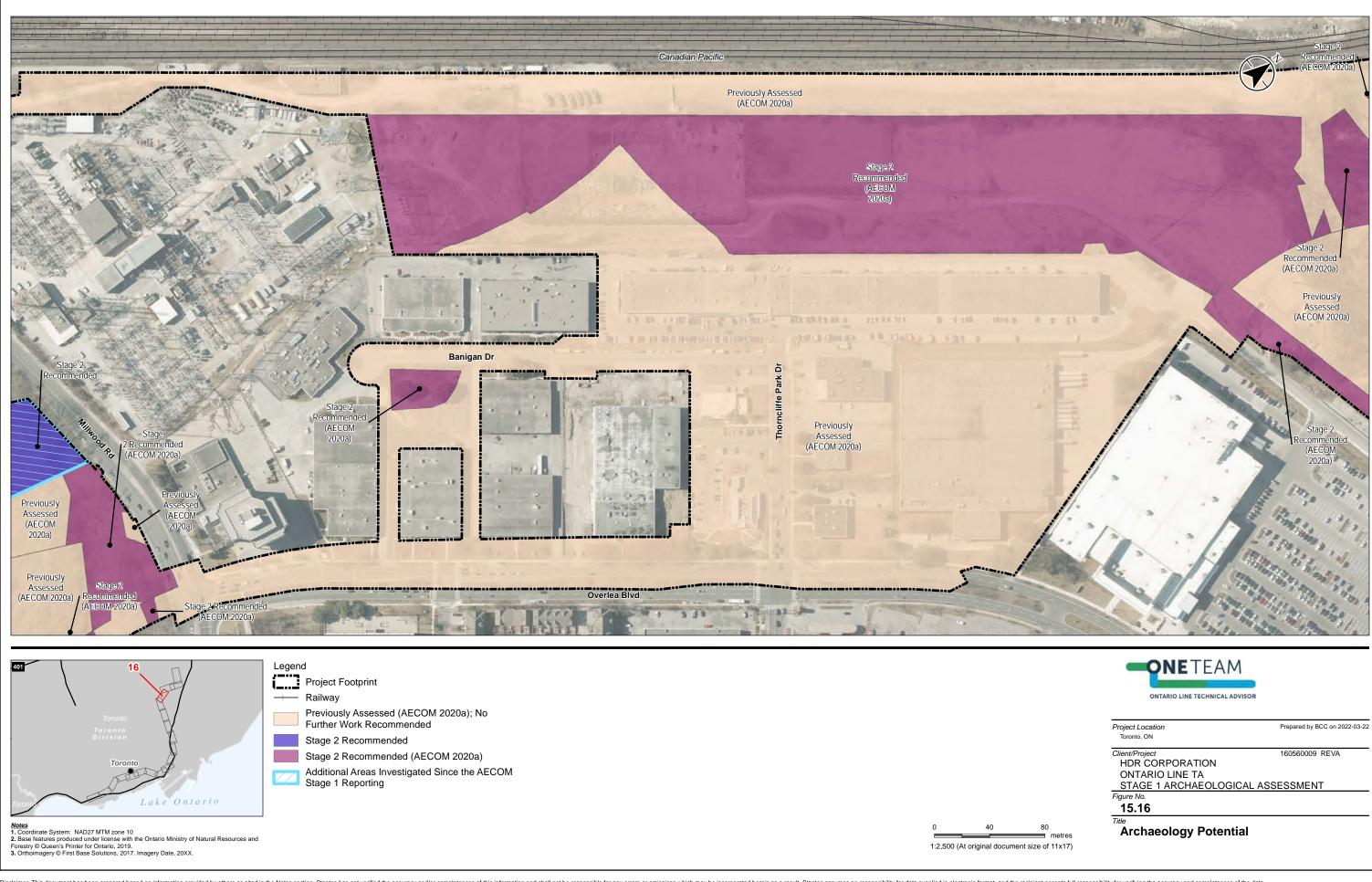
metres

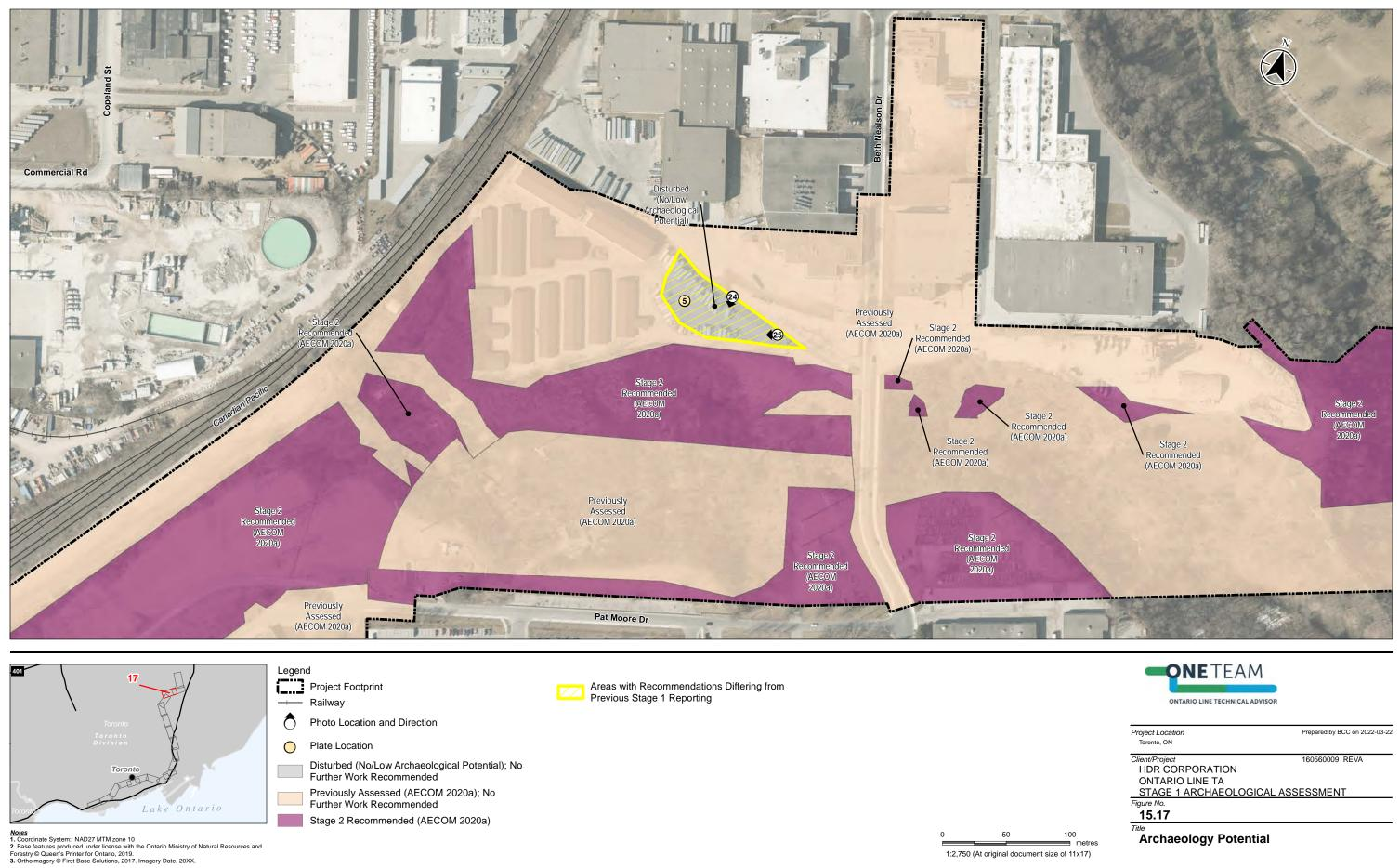


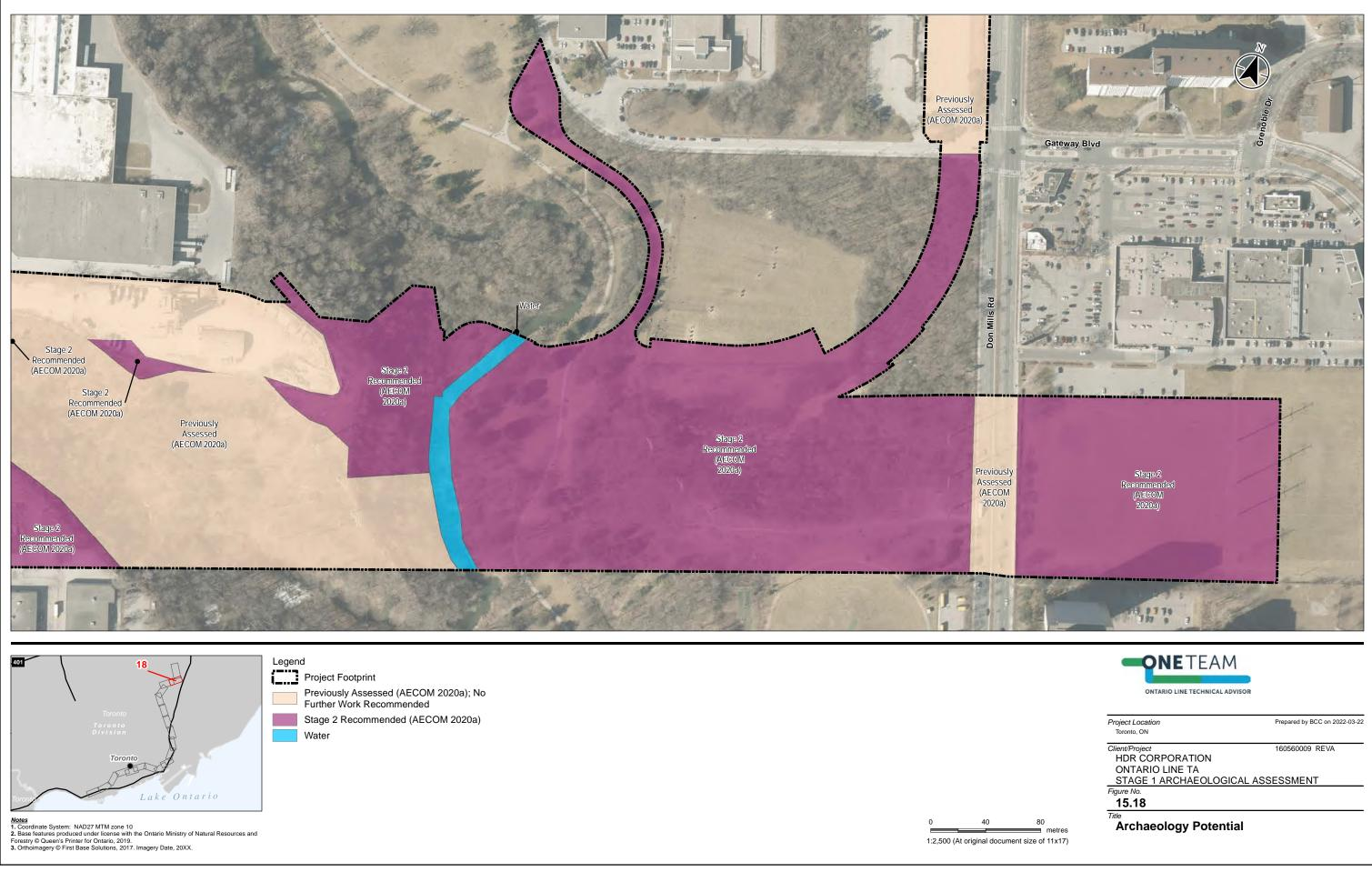


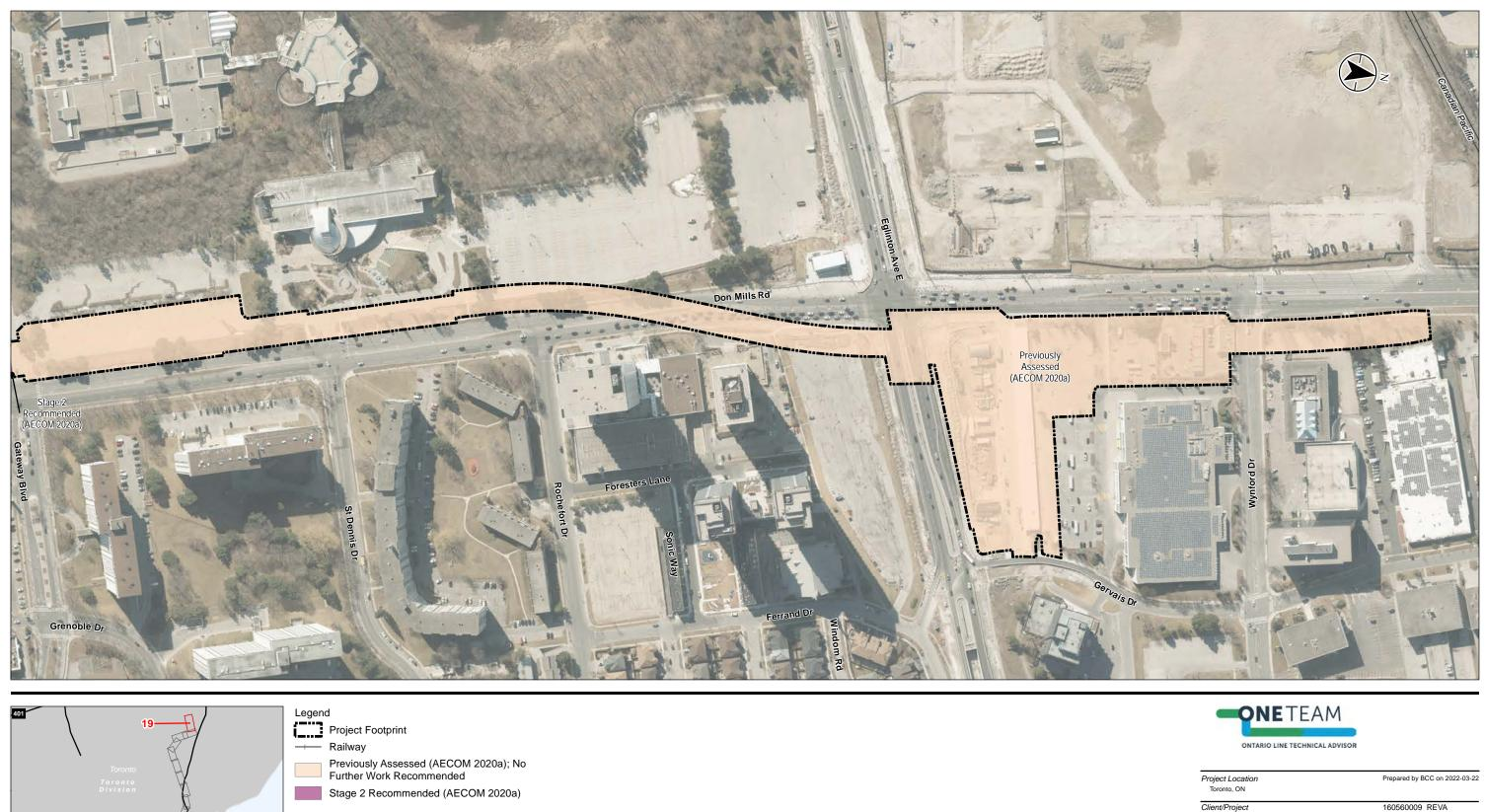












Lake Ontario
 Notes

 1. Coordinate System: NAD27 MTM zone 10

 2. Base features produced under license with the Ontario Ministry of Natural Resources and Forestry © Queen's Printer for Ontario, 2019.

 3. Orthoimagery © First Base Solutions, 2017. Imagery Date, 20XX.

50 1:3,000 (At original document size of 11x17)

Disclaimer: This document has been prepared based on information provided by others as cited in the Notes section. Stantec has not verified the accuracy and/or completeness of this information and shall not be responsibility for data supplied in electronic format, and the recipient accepts full responsibility for verifying the accuracy and completeness of the data.

Client/Project 160560009 RE HDR CORPORATION ONTARIO LINE TA STAGE 1 ARCHAEOLOGICAL ASSESSMENT Figure No. 15.19

100 metres Title Archaeology Potential



11 Closure

This report documents work that was performed in accordance with generally accepted professional standards at the time and location in which the services were provided. No other representations, warranties or guarantees are made concerning the accuracy or completeness of the data or conclusions contained within this report, including no assurance that this work has uncovered all potential archaeological resources associated with the identified property.

All information received from the client or third parties in the preparation of this report has been assumed by Stantec to be correct. Stantec assumes no responsibility for any deficiency or inaccuracy in information received from others.

Due to the nature of archaeological assessment, which consists of systematic sampling, Stantec does not warrant against undiscovered environmental liabilities nor that the sampling results are indicative of the condition of the entire property.

We trust this report meets your current requirements. Please do not hesitate to contact us should you require further information or have additional questions about any facet of this report.

STANTEC CONSULTING LTD.

Jeffrey Muir 2022.04.05 14:13:45 -04'00' **Quality Review** (signature) **Jeffrey Muir** Senior Archaeologist Digitally signed by Colin Varley Date: 2022.04.05 14:25:04 -04'00'

Independent Review

(signature)

Colin Varley Senior Associate, Environmental Services